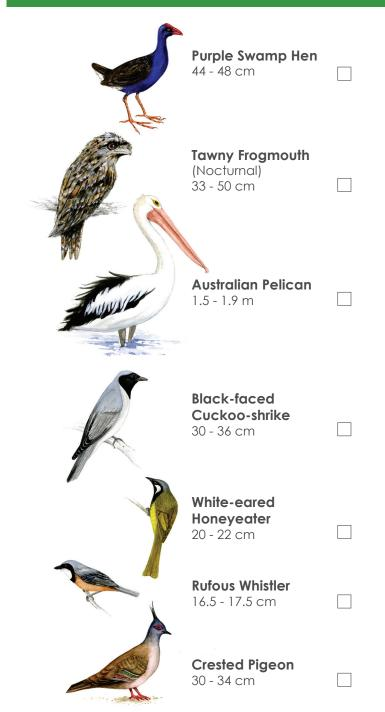

#### Occasionally Seen

### **Open Ground**





This brochure is produced by
BERG Mt Martha, and proudly sponsored by
Mornington Peninsula Shire's Art Stream
Community Grants

Artwork by Annie Dowd Printed on recycled paper

BERG Mt Martha – the Balcombe Estuary
Reserves Group Mt Martha Inc – is a friends
group formed in 1997 to preserve and
restore the bushland of the Balcombe
Estuary Reserves. Balcombe Creek, with
its estuary, is the largest unspoilt waterway
entering the eastern side of Port Phillip Bay.
The reserves cover 44 hectares of natural
bushland along the creek's lower reaches,
running from the Nepean Highway to the
beach.

New members are welcome. Email: info@berg.org.au Ph: 0447 160 288 Web: www.berg.org.au

# Birds of the Balcombe Estuary Reserves

Mount Martha









## **Estuary and Creek**

# Along the Boardwalk and Beyond





#### On the Beach



